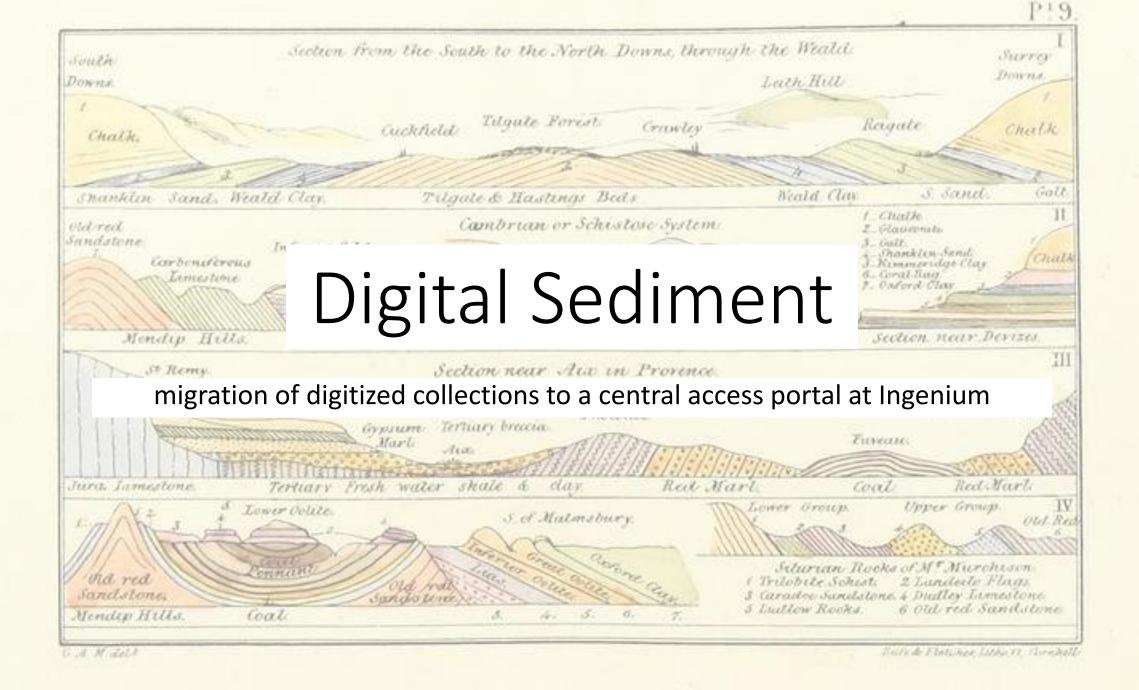
NOCANAda's Museums of Science and Innovation Musées des sciences et de l'innovation du Canada



migration of digitized collections to a central access portal at Ingenium


- 1. The digital sedimentary layers at Ingenium
- 2. Trends over time
- 3. Skeletons and what we could have done better
- 4. When the dust settles on Ingenium's Digital Archives

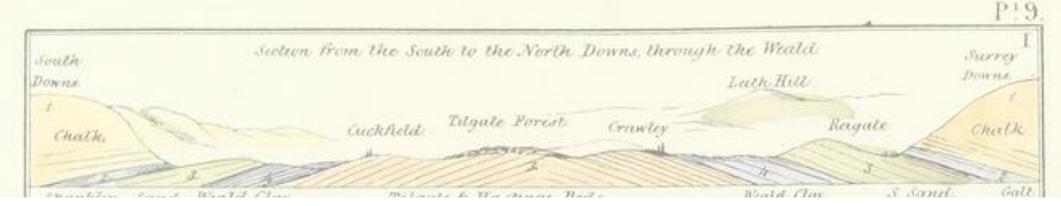


Poll: is there anyone here with a background in geology, archeology, or paleontology?

Survey answers:

- a) Geology
- b) Archeology
- c) Paleontology
- d) No background





Disclaimer: I have no background in geology, paleontology, or archeology. Any knowledge has been absorbed through pop culture.

tha red sandstones	Ponniant	The real and a series of the s	Siturian Rocks of M [®] Murchison (Tritobite Schisti 2 Landerle Flags 3 Caradre Sundstone 4 Dualley Limestone
Mendep Hills.	Coal	8. 4. S. 6. T.	5 Luction Rocks, 6 Old red Sandstone
G. M. M. Lett			Williade Flatinice Laborer Comment

Digital sediment: migration of digitized collections to a central access portal at Ingenium

172

1. The digital sedimentary layers at Ingenium

Exhibits: *Ken Molson: Building a Collection* (2004), Brushstrokes and Wingtips (2006), Canadian Aviation through Time (2007)

Exhibit: *High Flyers: Canadian Women in Aviation (1996)*



migration of digitized collections to a central access portal at Ingenium

Digital Archives:

- Unmediated access
- More available



s c d d d

Browse our Collections



Aubrey Mattingly Transportation



CN Images of Canada



Hawker Siddeley fonds








migration of digitized collections to a central access portal at Ingenium

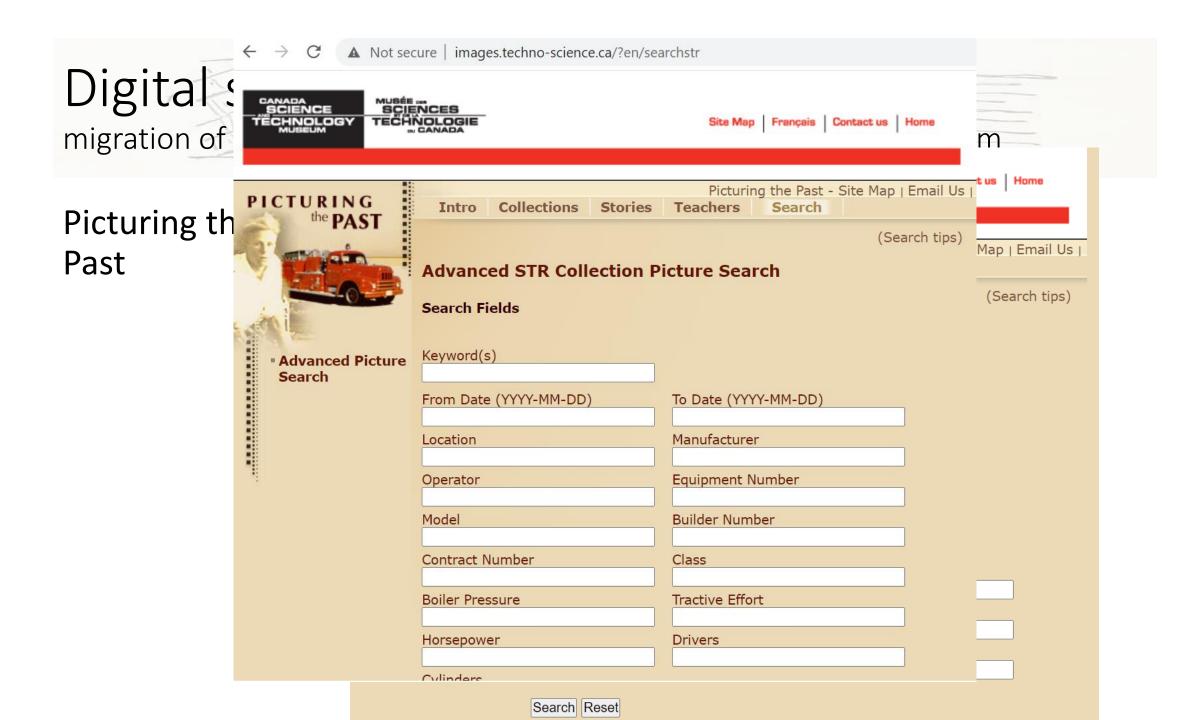
Picturing the Past



migration of digitized collections to a central access portal at Ingenium

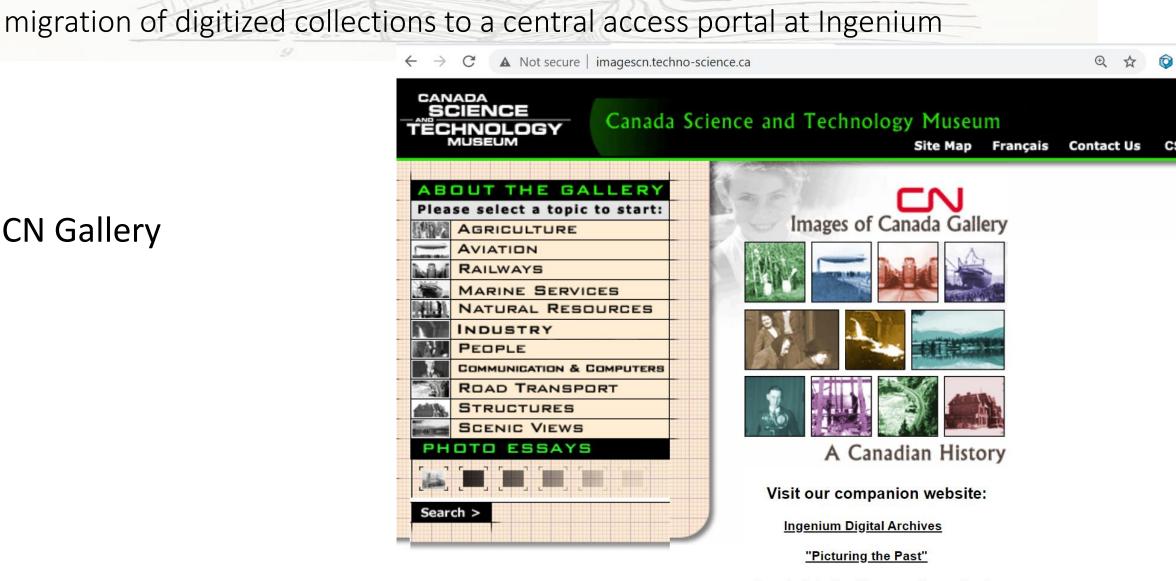
Picturing the Past





CN Gallery

Digital sediment:



Canada Aviation Museum - Image Bank

migration of digitized collections to a central access portal at Ingenium

CN Gallery

	E Musée	des
À PROPOS DE La galerie Agriculture	Vous êtes dans <u>Vues pittoresques</u> > <u>Scènes de la campagne</u>	
AVIATION	Galerie Le Canada vu par le CN	
CHEMINS DE FER		
SERVICES MARITIMES	Chemin menant à la plage, Trois- Pistoles (Québec)	
RESSOURCES NATURELLES	Trois Pistoles, Québec, Canada	
INDUSTRIE	Photographe : anonyme	
GENS	Sujet : Routes / Plages	
COMMUNICATION ET INFORMATIQUE	Nº d'image : CN009041 SMSTC/Collection CN	
TRANSPORTS ROUTIERS		
STRUCTURES	PLEINE GRANDEUR	
VUES PITTORESQUES		
ÉTUDES Photos	🖸 PARTAGER 📲 🎡 🌃	
LA GALERIE		
< Galerie – Accueil		
< Requête de photos 🖂		

Digital sediment: migration of digitized collections to a central access portal at Ingenium

TAR 7 .--- VERTICAL SECTION OF LEWES LEVELS *

CASM Image Bank

Image Bank

Image Bank Home

Welcome to the Canada Aviation and Space Museum's Image Bank, a collection of digitized images of aircraft, people, and places, dating from the early twentieth century up to the present day. Over 15,000 images of various aircraft types used in a variety of functions, both Canadian and foreign, are available for browsing.



To search by manufacturer please use the Manufacturers List.

Search the Image Bank

Search Type	Search Terms	
Negative number:		
Registration:		
Aircraft name:		
Period of operation:	···· v	
Number of images per page	10 🗸	
Search	Reset	



Image Information

Image ID:

Detail Information

Model:	Hoffar 1	
Manufacturer:	Hoffar [LIST]	
Registration:	N/A.	

Service Information

Period:

Pioneer Era

10019

Objects, Persons and Events

Named person(s):	N/A
Event:	N/A

10019

NAM STAFF OMAR CLARKE UPLANDS, 1961



HOFFAR MODEL

PP05 2646

Poll questions:

Did your institution receive funding through these programs?

- 1) Canadian Culture Online Programme Canadian Memory Fund
- 2) Canadian Culture Online Programme Virtual Museum of Canada
- 3) Industry Canada SchoolNet Digital Collections

If so, are the sites they funded still online?

- 1) Yes
- 2) No

migration of digitized collections to a central access portal at Ingenium

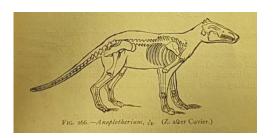
2. The digital sedimentary layers at Ingenium: what trends did we find in the dirt?


- Sites still alive, but fixed in time
- Why did each get stuck?
 - Project-based to ongoing program
 - What's next?
 - Technological obsolescence
- Collection access tools vs mediated access? 1.5/3
- Metadata profile adapted to each collection and each digitization project
- Digitization projects can add or modify collections metadata, layers on

migration of digitized collections to a central access portal at Ingenium

3. The digital sedimentary layers at Ingenium: what skeletons did we find in the dirt?

- No rights statements, sometimes creators are identified
- What are we describing? Photograph or subject of photograph?
- Metadata not mapped to descriptive standards
 - Language of metadata according to standard
- Indigenous content made available
 - To represent the diversity of the country à la CCOP?
 - Internet access as equal access





 $\leftarrow \rightarrow$

C

migration of digitized collections to a central access portal at Ingenium

Revised CN Gallery catalogue record for Indigenous content

	·	-1 - 1
CANADA SCIENCE TECHNOLOG MUSEUM	Canada Science	e and Technology Museum Site Map Français
ABOUT THE GALLERY AGRICULTURE		riginal Peoples > Family Life
AVIATION	CN Images of C	Canada Gallery
RAILWAYS		
MARINE Services		Ojibwa man carrying wooden box on his shoulders, while walking through cleared bush in Northern Ontario.
NATURAL Resources		Original caption: "Nipigon Ontario - Indian packer"
INDUSTRY		Nipigon, Ontario, Canada
PEOPLE		[n.d.] Photographer: unknown
COMMUNICATION & COMPUTERS		Subject: Indians of North America Ontario / Ojibwa Indians / Forests and
ROAD TRANSPORT		forestry Image No.: CN005676
STRUCTURES	FULL SIZE	CSTMC/CN Collection
SCENIC VIEWS	\mathbf{U}	
PHOTO	🖸 SHARE 📲 🎡 🛃	
SEARCH THE		

A Not secure | imagescn.techno-science.ca/people/index_choice.cfm?id=161&photoid=-17154110..

Digital sediment: migration of digitized collections to a central access portal at Ingenium

4. Digital Archives in the dirt:

- Did not escape a universalist point of view at first – internet access as equal access
 - take down Indigenous content or leave up?

FIG. 28.—Conversion of rock (R) into subsoil (S) and soil (S'), near Welshpool. (Drawn from a photograph.)

"Indigenous content – Some collections previously published in **Digital Archives may have** Indigenous content....Our current practice is to consult and seek consent of Indigenous communities, where identifiable, prior to publishing or republishing images with Indigenous content."

Drainage Area

migration of digitized collections to a central access portal at Ingenium

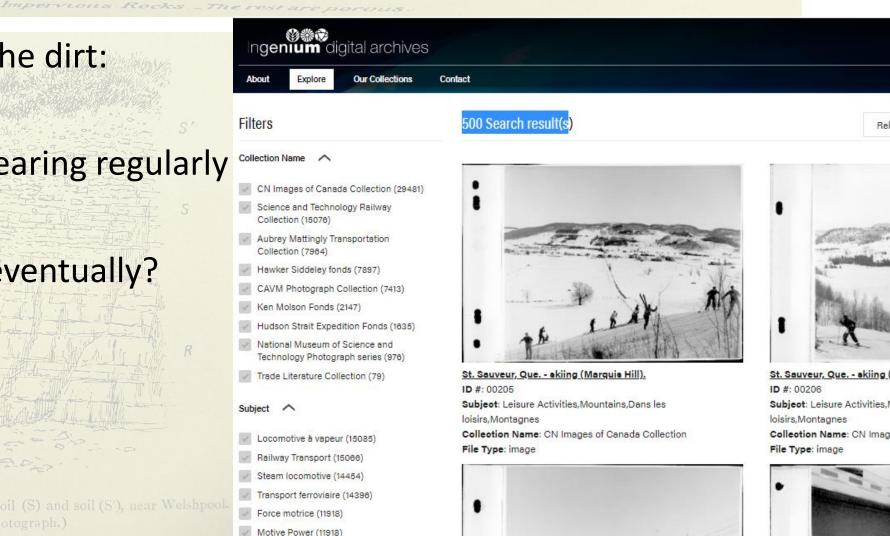
- 4. Digital Archives in the dirt:
- Did not escape a universalist point of view at first internet access as equal access
 - take down Indigenous content or leave up?
- Unmediated access
 - Participatory cataloguing/shared authority
- Rights research
- Descriptions to RAD standards but what are we describing?
- New content appearing regularly

Digital sediment: migration of digitized collections to a central access portal at Ingenium

Digital Archives in the dirt:

- New content appearing regularly
- Stuck in time?
- Curated content eventually?

FIG. 28.—Conversion of rock (R) into subsoil (S) and soil (S'), near Welshpoo (Drawn from a photograph.)



Canadian Pacific Railway Co. (2283)

Drainage Area

migration of digitized collections to a central access portal at Ingenium

What do we do to preserve our fossils?

-IT – Jurassic Park-level efforts to keep them alive

-Archives – preservation project (WARC files, screen recordings, gathering contextual information on their development)

TAR 7 .--- VERTICAL SECTION OF LEWES LEVELS .

migration of digitized collections to a central access portal at Ingenium

Canada

Thank you for digging with me!

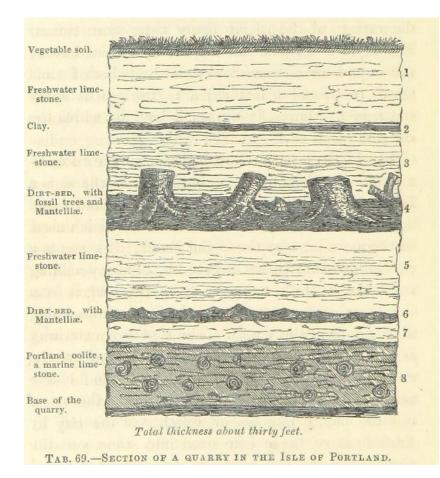
Illustration credits:

CSTM Library, Rare Books Marvels of Geology and Physical Geography, 1890.

British Library, Flickr <u>Text-Book of Geology</u>, 1882; <u>An Introduction to Geology..., 1812;</u> <u>The Wonders of Geology..., 1839; Elements of Geology..., 1878</u>

Adele Torrance <u>atorrance@ingeniumcanada.org</u> @SciTechArchives





IngeniumCanada.org